
TANIO TACES



Kilkenny County Council Comhairle Chontae Cill Chainnigh

THE FERRYBANK-BELVIEW Draft Local Area Plan

(1st Public Display)

July 2008

FERRYBANK / BELVIEW DRAFT LOCAL AREA PLAN 1ST DISPLAY PERIOD, JULY 2008

Prepared on behalf of:
Kilkenny County Council,
County Hall,
John Street,
Kilkenny.
Tel. 056 7794010
Email planning@kilkennycoco.ie
Web: www.kilkennycoco.ie



By: National Building Agency Limited, "Hatherton", Richmond Avenue South, Milltown, Dublin 6. Tel. 01 497 9654

Fax. 01 497 2540 Email info@nba.ie Web: www.nba.ie



Table of Contents

Section 1: Introduction and Strategic Context

1.1	The Ferrybank-Belview Local Area Plan - An Overview	1
1.2	Strategic Context	6 15
1.3	Ferrybank-Belview: A Strategic Vision	13
Secti	ion 2: Policies and Objectives	
2.1	Effective Transport and Movement	23
2.2	Retail	32
2.3	Built Heritage	35
2.4	Archaeological Heritage	40
2.5	Residential Development	42
2.6	Natural Environment	47
2.7	Open Space and Public Amenity	53
2.8	Recreation and Community Facilities	56
2.9	Tourism, Arts and Culture	60
2.10	Employment, Enterprise and Economic Development	64
2.11	Engineering, Infrastructure and Utilities	71
2.12	Implementation and Finance	79
Secti	ion 3: Development Management	
3.1	Reasons for Development Management	81
3.2	New Residential Development	81
3.3	Design and Layout of Residential Developments	84
3.4	Open Space and Natural Environment	88
3.5	Changes of Use and Alterations to Dwellings	92
3.6	Heritage Issues	93
3.7	Environmental Issues	94
3.8	Sustainability / Energy Efficiency	94
3.9	Construction Standards	96
3.10	Car Parking and Cycling Facilities	97
3.11	Retail	100
3.12	Telecommunications Antennae	102
3.13	Automatic Teller Machines	102
3.14	Entertainment / Dining Facilities	102
3.15	Childcare Facilities	103
3.16	Nursing Homes	103
	Service Stations	104
3.18	Access for the Disabled	104

List of Maps

Within Docume	nt		
Map 1	Location	1	
Map 2	Study Area for Local Area Plan	3	
Map 3	Existing Land Use	4	
Map 4	Environmental Parameters	9	
Map 5	Topography	10	
Map 6	Transport Concept	26	
Map 7	Built Heritage	37	
Folded and inse	erted at back		
Map 8	Development Objectives		
Map 9	Land Use Zoning		
List of Table	es ·		
Table 1	Population of plan area	12	
Table 2	PLUTS Population Projections	13	
Table 3	PLUTS Projected Dwellings Growth	13	
Table 4	Structures included in the County Development Plan RPS	36	
Table 5	Structures included in the County Kilkenny NIAH	36	
Table 6	Structures proposed for inclusion in the RPS	38	
Table 7	Density Categories	82	
Table 8	Recommended Minimum Floor Areas	82	
Table 9	Private Open Space – Urban	83	
Table 10	Design Guide Criteria	84	
Table 11	Minimum Private Open Space Requirements	91	
Table 12	Kilkenny County Council Car Parking Standards		
List of Char	ts		
Chart 1	Population of the plan area 1996 – 2006	11	
Chart 2	·		
Chart 3	Persons by means of travel 2		
List of Imag	jes — — — — — — — — — — — — — — — — — — —		
Image 1	Landmark Building at Newrath	17	
Image 2	Mixed Use Street at Christendom	17	
Image 3	Proposed Ferrybank-Abbeyalnds Urban Village	19	
Appendices			
Appendix 1	List of Appropriate Use in Land Use Zones		
Appendix 2	Existing Retail Floorspace		
Appendix 3	Built Heritage		
Appendix 4	Archaeological Records		
Appendix 5	Community Facilities Matrix		

Section 1: Introduction and Strategic Context

1.1 The Ferrybank-Belview Local Area Plan - An Overview

This Local Area Plan (LAP) outlines a strategy for the proper planning and sustainable development of an area of land stretching from Grannagh to Belview and from the River Suir to the line of the Waterford bypass. Historically this area was covered by two separate plans known as the Waterford City Environs Plan (which formed part of the Kilkenny County Development Plan 2002) and the Belview Action Area Plan (2000). This new plan will cover both areas in one plan and will be known as the Ferrybank-Belview Local Area Plan.

This LAP attempts to look into the future and provide a vision of how the area can develop as part of the Waterford City Gateway. It also provides some ideas on how this vision can be achieved, and on what new services and facilities are needed.

1.1.1 What is a Local Area Plan?

An LAP is a legal document and is a public statement of planning policies. It consists of a written statement, together with maps and other illustrations, indicating development objectives and planning control policies. This LAP is also consistent with the policies and objectives of the Kilkenny County Development Plan 2008 – 2014 (herein referred to as the County Development Plan). All planning applications will be measured against the contents of this LAP. It is valid for six years following adoption by Kilkenny County Council (herein referred to as the Council); however, it is important that this LAP is set within a longer-term, strategic perspective for the next twenty years (See Map 1, Location). The Council may at any time amend or revoke this LAP.



Map 1: Location Map

1.1.2 Legal Basis of a Local Area Plan

This LAP has been prepared in accordance with sections 18, 19 and 20 of the Planning and Development Act, 2000 and the Planning and Development (Amendment) Act, 2002 which sets out the provisions for the preparation of Local Area Plans. It is also in accordance with the Strategic Environmental Assessment (SEA) Directive (2001/42/EC), the objective of which is to provide for a high level of environmental protection and to contribute to the integration of environmental considerations into the preparation and adoption of plans.

All relevant policies and objectives referred to in the County Development Plan apply to this area and it is important to note that if any conflicts arise, the County Development Plan supersedes the content of this LAP.

1.1.3 Extent of Local Area Plan study area

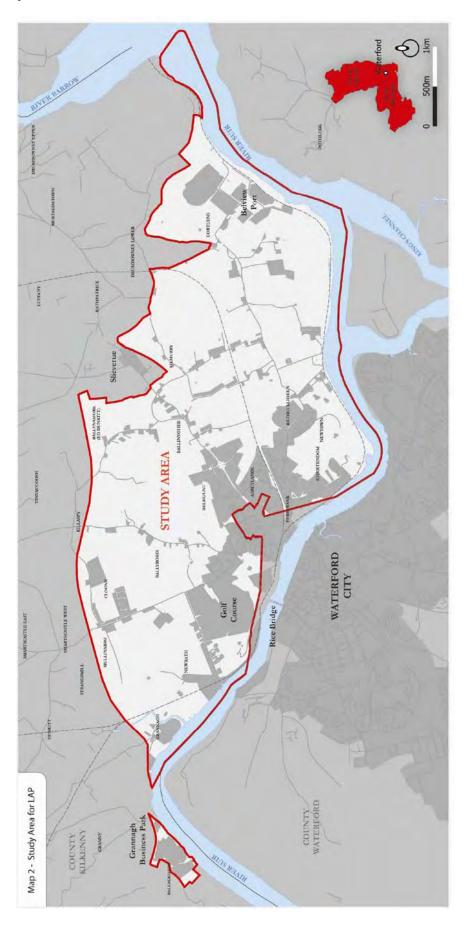
This LAP covers the area stretching from Grannagh in the west to Belview in the east and from the administrative boundary with Waterford City to the line of the Waterford City bypass taking in the townlands of Newrath, Mullinabro, Cloone, Ballyrobin, Rockshire, Killaspy, Belmount, Abbeylands, Christendom, Newtown, Ballynamona, Ballinavoher, Ratchculliheen, Kilmurry and Gorteens. It also includes the eastern section of the suburb of Ferrybank and the village of Milepost (See Map 2, Study area for LAP). It excludes the village of Slieverue, which is addressed through its own LAP, the Slieverue Local Area Plan 2006 – 2012.

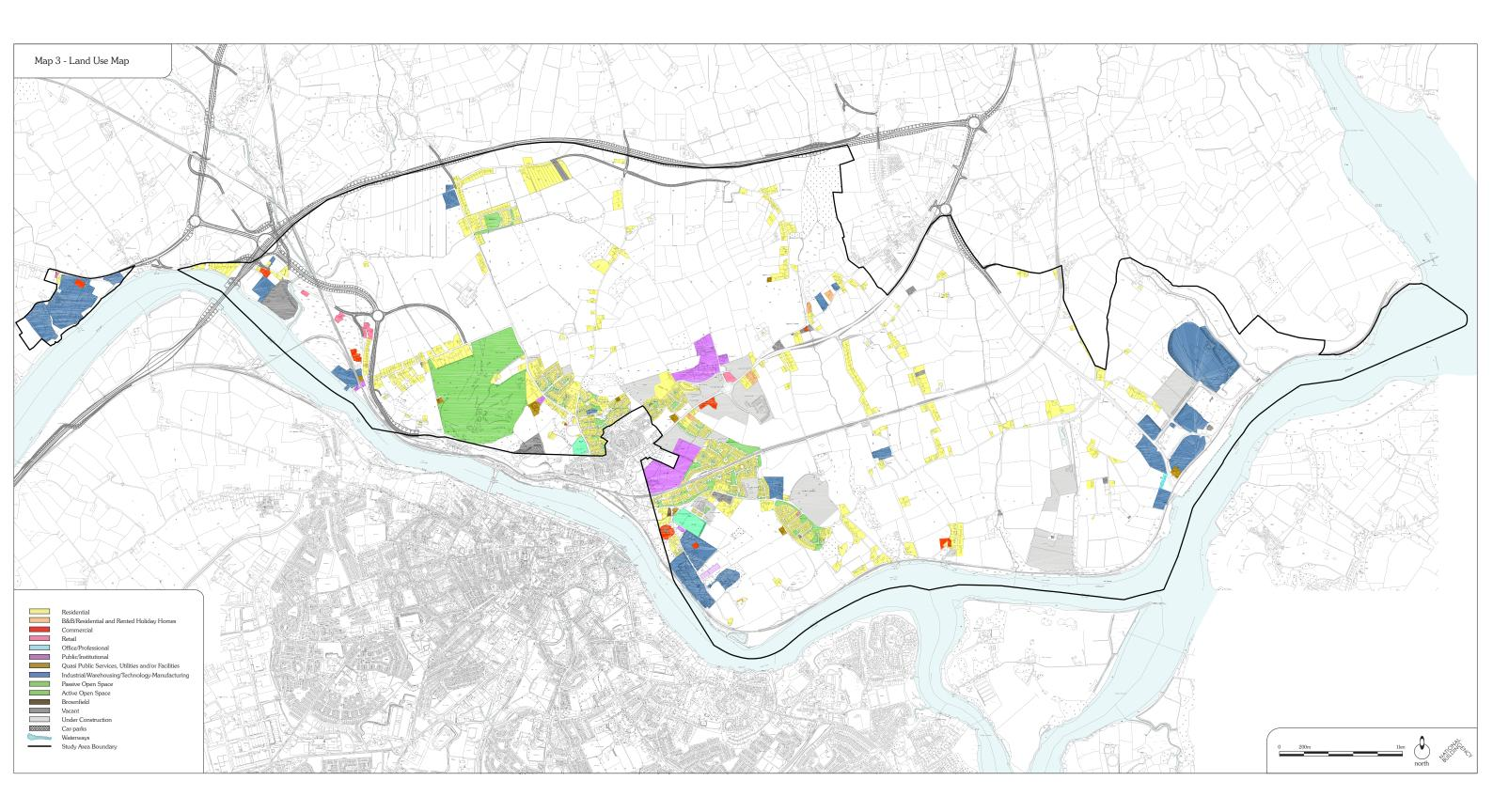
1.1.4 The Plan Area Today

The plan area is currently experiencing a considerable amount of development pressure. Significant road improvements are underway, including the upgrade of the N9, which will consist of a motorway/high quality dual carriageway linking Waterford to Dublin, and the N25 Waterford City bypass. Associated with these road improvements, new interchanges will be constructed, creating strategic sites with significant development potential. Another important factor influencing the plan area at present is the construction of a new shopping centre at Ferrybank-Abbeylands, which will incorporate a variety of retail, health/medical, leisure and offices units. The area is also home to Belview Port, the country's fastest growing port, where significant expansion is envisaged (See Map 3, Existing Land Use).

The plan area has experienced significant population growth in recent years, and is expected to experience even greater growth in the near future. A recent study commissioned by Waterford City Council in 2002 – the *Waterford Planning, Land Use and Transportation Study* (PLUTS) – anticipates a population increase of almost 30,000 people in Waterford City and Environs by 2020, with the area north of the River Suir predicted to experience an increase of 12,000 people. Such levels of development and population increase pose significant challenges for the plan area.

Map 2: Study Area for LAP





1.1.5 The Purpose of this Local Area Plan

The purpose of this LAP is to provide guidance on the future development of the plan area and to ensure that such development occurs in a planned and orderly manner. It will seek to address:

- o The need to accommodate the future growth of Waterford which is designated as a Gateway City in the National Spatial Strategy.
- o The need to protect the heritage and distinct environmental quality of the study area.
- o The need for increased community services and facilities, such as schools, community halls, sport and recreation facilities, health facilities, etc.
- The need to provide the above services and facilities in conjunction with, and close to, new housing.
- o The need for adequate economic and employment opportunities in the area.
- o The need to provide various types of open space to meet the demands of a growing community, e.g. playgrounds, playing fields and public parks.

1.1.6 How to use this Local Area Plan

This LAP is set out in three key sections:

- 1) Strategic Context This section examines the major issues facing the Ferrybank-Belview area in the future from national, regional and local perspectives, with a specific focus on the establishment of a strategic framework for land use zoning decisions.
- **Policies and Objectives** This section includes broad policies and specific objectives relating to key themes, with the aim of achieving a higher quality environment for living, working and investing in the area.
- **3) Development Control** This section provides standards and guidance for development and will be used to assess future planning applications in the area.

Please refer to Map 2, Study area for LAP to identify the location of the various townlands within the Ferrybank-Belview area. These townlands will be mentioned frequently in the key sections of this LAP.